

# Where buses go

- 49** Black numbers - buses run all day, seven days a week.
- 521** Red numbers - buses do not run every day.
- 812** Green numbers - Bus passes, Travelcards, Oyster and Contactless pay as you go are not accepted.
- 14** Blue numbers - buses running throughout the day and night.
- N8** N-prefix routes run at night only, from about midnight until early morning, seven days a week.

## Wheelchair accessibility

**Buses** - All routes in London are wheelchair accessible. However, some journeys on route 15 (09:50-18:30 daily) use heritage Routemaster buses, which are not suitable for wheelchair users.

**Underground** - For details of Tube stations with wheelchair access please pick up a copy of the Tube Step-free Guide.

**Taxis** - All taxis are wheelchair accessible. Your driver will be able to secure the wheelchair for your comfort and safety.

**13**  
**N13**  
Aldwych  
Traralgar Square,  
Piccadilly Circus,  
Oxford Circus,  
Portman Square,  
Baker Street,  
St. John's Wood,  
Swiss Cottage,  
Finchley Road,  
Golders Green  
Night bus N13  
continues to:  
Henley's Corner,  
Finchley Central,  
North Finchley

**14** **024hr** **Day**  
**Warren Street Station**  
Tottenham Court Road,  
Piccadilly Circus,  
Green Park,  
Hyde Park Corner,  
Knightsbridge,  
South Kensington,  
Fulham Broadway,  
Putney Heath  
(Green Man)

**15**  
**N15**  
Traralgar Square  
Aldwych,  
St. Paul's,  
Monument,  
Tower of London,  
Aldgate East,  
Stepney,  
Limehouse,  
Poplar  
Route 15 continues to:  
Blackwall  
(DLR Station)  
or Night bus N15 to:  
Canning Town

**16**  
**N16**  
Victoria  
Hyde Park Corner,  
Marble Arch,  
Edgware Road,  
Maida Vale,  
Kilburn,  
Cricklewood  
(Bus Garage)

**17**  
**N17**  
London Bridge Station  
Monument,  
Cannon Street,  
St. Paul's,  
Ludgate Circus,  
Holborn Circus,  
Gray's Inn Road,  
Caledonian Road,  
Holloway (Nag's Head),  
Archway Station

**18**  
**N18**  
Subway & Harrow Road Station  
Wembley Central,  
Stonebridge,  
Old Ford  
(Parnell Road)

**19**  
**N19**  
Finsbury Park  
Edgware Road & Islington  
Islington (Angel),  
Finsbury Park,  
Bloomsbury,  
Tottenham Court Road  
Station,  
Aldwych  
Route 26 continues to:  
Waterloo  
or Night bus N26  
continues to:  
Traralgar Square

**20**  
**N20**  
Hackney Wick  
Camden Heath,  
Liverpool Street  
Station,  
Bank,  
St. Paul's,  
Aldwych  
Route 26 continues to:  
Waterloo  
or Night bus N26  
continues to:  
Traralgar Square

**21**  
**N21**  
Lewisham  
New Cross,  
Old Kent Road,  
Bricklayers Arms,  
Borough,  
London Bridge,  
Monument,  
Bank  
Route 21 continues to:  
Moorgate,  
Limehouse,  
Hoxton,  
Midway Park,  
Queensway High Street,  
Hammermith,  
Stamford Brook,  
Sloane Square,  
High Road,  
Chiswick  
(Business Park)

**22**  
**N22**  
Piccadilly Circus  
Hyde Park Corner,  
Knightsbridge,  
Sloane Square,  
Chelsea,  
Parsons Green,  
Putney Bridge,  
Putney Common  
Night bus N22  
continues to:  
Barnes Bridge

**23** **024hr** **Day**  
**Liverpool Street Station**  
Bank,  
St. Paul's,  
Aldwych,  
Traralgar Square,  
Piccadilly Circus,  
Oxford Circus,  
Marble Arch

**24** **024hr** **Day**  
**Pinico (Grosvenor Road)**  
Westminster,  
Traralgar Square,  
Tottenham Court Road,  
Camden Town,  
Cannon Street,  
St. Paul's,  
Fleet Street,  
Aldwych,  
Traralgar Square,  
Westminster,  
St. Paul's,  
Aldwych,  
Traralgar Square,  
Piccadilly Circus,  
Oxford Circus,  
Marble Arch

**25** **024hr** **Day**  
**Oxford Circus**  
Tottenham Court Road  
Station,  
Holborn Circus,  
Holborn Circus,  
Bank,  
Soho,  
Traralgar Square,  
Traralgar Square

**26**  
**N26**  
Hackney Wick  
Camden Heath,  
Liverpool Street  
Station,  
Bank,  
St. Paul's,  
Aldwych  
Route 26 continues to:  
Waterloo  
or Night bus N26  
continues to:  
Traralgar Square

**27** **024hr** **Day**  
**Chalk Farm (Morrison's)**  
Camden Town,  
Warren Street Station,  
Baker Street Station,  
Edgware Road Station,  
Paddington,  
Knightsbridge,  
South Kensington,  
Fulham Broadway,  
Putney Heath  
(Green Man)

**28**  
**N28**  
Wandsworth  
Wandsworth Bridge,  
Kensington Olympia,  
Kensington High Street,  
Notting Hill Gate,  
West Kensington,  
Aldwych,  
Traralgar Square  
Night bus N28  
continues to:  
Lea Bridge Road,  
Leyton (Baker's Arms),  
Walthamstow Central  
Station

**29**  
**N29**  
Traralgar Square  
Leicester Square,  
Tottenham Court Road,  
Oxford Circus,  
Marble Arch,  
Cricklewood  
(Bus Garage)

**30**  
**N30**  
Marble Arch  
Baker Street,  
Euston Station,  
St. Pancras,  
King's Cross,  
Islington (Angel),  
Holloway (Nag's Head),  
Archway Station

**31**  
**N31**  
Camden Town  
Chambers Farm,  
Swiss Cottage,  
Kilburn  
Night bus N31  
continues to:  
Holland Park,  
Shepherd's Bush,  
White City  
(Bus Station)  
or Night bus N31  
continues to:  
Kensington High Street,  
Harrow,  
Uxbridge,  
Chiswick  
(Business Park)

**32**  
**N32**  
Clapham Junction  
Edgware Road,  
Brixton,  
Camberwell Green,  
Shoreditch,  
Elephant & Castle,  
London Bridge,  
Liverpool Street  
Station,  
St. Paul's,  
Aldwych  
Route 26 continues to:  
Waterloo  
or Night bus N26  
continues to:  
Traralgar Square

**33** **024hr** **Day**  
**Queen's Park Station**  
Maida Hill,  
Bayswater,  
Marble Arch,  
Hyde Park Corner,  
Victoria,  
Vauxhall,  
Kennington Oval,  
Camberwell Green,  
Peckham,  
New Cross Gate

**34** **024hr** **Day**  
**Warren Street Station**  
Tottenham Court Road,  
Piccadilly Circus,  
Green Park,  
Hyde Park Corner,  
Knightsbridge,  
South Kensington,  
Fulham Broadway,  
Putney Heath  
(Green Man)

**35** **024hr** **Day**  
**Clapham Junction**  
Edgware Road,  
Brixton,  
Camberwell Green,  
Shoreditch,  
Elephant & Castle,  
London Bridge,  
Liverpool Street  
Station,  
St. Paul's,  
Aldwych  
Route 26 continues to:  
Waterloo  
or Night bus N26  
continues to:  
Traralgar Square

**36** **024hr** **Day**  
**Queen's Park Station**  
Maida Hill,  
Bayswater,  
Marble Arch,  
Hyde Park Corner,  
Victoria,  
Vauxhall,  
Kennington Oval,  
Camberwell Green,  
Peckham,  
New Cross Gate

**37** **024hr** **Day**  
**Chalk Farm (Morrison's)**  
Camden Town,  
Warren Street Station,  
Baker Street Station,  
Edgware Road Station,  
Paddington,  
Knightsbridge,  
South Kensington,  
Fulham Broadway,  
Putney Heath  
(Green Man)

**38**  
**N38**  
Victoria  
Hyde Park Corner,  
Green Park,  
Piccadilly Circus,  
Tottenham Court Road  
Station,  
Bank  
Route 21 continues to:  
Moorgate,  
Limehouse,  
Hoxton,  
Midway Park,  
Queensway High Street,  
Hammermith,  
Stamford Brook,  
Sloane Square,  
High Road,  
Chiswick  
(Business Park)

**39**  
**N39**  
King's Cross  
St. Pancras,  
Euston Station,  
Oxford Circus,  
Marble Arch,  
Edgware Road,  
Maida Vale,  
Kilburn,  
Cricklewood  
(Bus Garage)

**40**  
**N40**  
Aldgate  
Fenchurch Street,  
Monument,  
London Bridge,  
Elephant & Castle,  
Oxford Circus,  
Piccadilly Circus,  
Traralgar Square,  
Piccadilly Circus,  
Oxford Circus,  
Marble Arch

**41**  
**N41**  
Liverpool Street  
Bank,  
St. Paul's,  
Aldwych,  
Traralgar Square,  
Piccadilly Circus,  
Oxford Circus,  
Marble Arch

**42**  
**N42**  
Liverpool Street  
Bank,  
St. Paul's,  
Aldwych,  
Traralgar Square,  
Piccadilly Circus,  
Oxford Circus,  
Marble Arch

**43** **024hr** **Day**  
**London Bridge Station**  
Monument,  
Cannon Street,  
St. Paul's,  
Ludgate Circus,  
Holborn Circus,  
Gray's Inn Road,  
Caledonian Road,  
Holloway (Nag's Head),  
Archway Station

**44**  
**N44**  
Victoria  
Ebury Bridge Road,  
Harrow Road,  
Battersea,  
Wandsworth,  
Tooting Broadway,  
Tooting Station

**45**  
**N45**  
King's Cross  
(St. Pancras)  
Farringdon Road,  
Blackfriars,  
Oxford Circus,  
Holloway (Nag's Head),  
Frien Barnet

**46**  
**N46**  
Lancaster Gate  
Paddington,  
Bayswater,  
Westbourne Grove,  
Ladbroke Grove,  
Ludgate Circus,  
Holborn Circus,  
Gray's Inn Road,  
Caledonian Road,  
Holloway (Nag's Head),  
Archway Station

**47** **024hr** **Day**  
**Shoreditch**  
Liverpool Street  
Station,  
Banking,  
Monument,  
London Bridge,  
Fenchurch Street,  
Piccadilly Circus,  
Traralgar Square,  
Piccadilly Circus,  
Oxford Circus,  
Marble Arch

**48**  
**N48**  
London Bridge Station  
Monument,  
Cannon Street,  
St. Paul's,  
Ludgate Circus,  
Holborn Circus,  
Gray's Inn Road,  
Caledonian Road,  
Holloway (Nag's Head),  
Archway Station

**49**  
**N49**  
White City  
(Bus Station)  
Shepherd's Bush,  
Kensington High Street,  
South Kensington,  
Chelsea,  
Clapham Junction

**50**  
**N50**  
Victoria  
Hyde Park Corner,  
Knightsbridge,  
Kensington,  
Notting Hill Gate,  
Ebury Court,  
Kensal Rise,  
Willesden High Road,  
Willesden Green,  
Kensal Rise,  
(Bus Garage)

**51**  
**N51**  
Clapham Junction  
Edgware Road,  
Brixton,  
Camberwell Green,  
Shoreditch,  
Elephant & Castle,  
London Bridge,  
Liverpool Street  
Station,  
St. Paul's,  
Aldwych  
Route 26 continues to:  
Waterloo  
or Night bus N26  
continues to:  
Traralgar Square

**52** **024hr** **Day**  
**Queen's Park Station**  
Maida Hill,  
Bayswater,  
Marble Arch,  
Hyde Park Corner,  
Victoria,  
Vauxhall,  
Kennington Oval,  
Camberwell Green,  
Peckham,  
New Cross Gate

**53** **024hr** **Day**  
**Warren Street Station**  
Tottenham Court Road,  
Piccadilly Circus,  
Green Park,  
Hyde Park Corner,  
Knightsbridge,  
South Kensington,  
Fulham Broadway,  
Putney Heath  
(Green Man)

**54** **024hr** **Day**  
**Clapham Junction**  
Edgware Road,  
Brixton,  
Camberwell Green,  
Shoreditch,  
Elephant & Castle,  
London Bridge,  
Liverpool Street  
Station,  
St. Paul's,  
Aldwych  
Route 26 continues to:  
Waterloo  
or Night bus N26  
continues to:  
Traralgar Square

**55**  
**N55**  
Oxford Circus  
Tottenham Court Road  
Station,  
Bank  
Route 21 continues to:  
Moorgate,  
Limehouse,  
Hoxton,  
Midway Park,  
Queensway High Street,  
Hammermith,  
Stamford Brook,  
Sloane Square,  
High Road,  
Chiswick  
(Business Park)

**56**  
**N56**  
St. Bartholomew's  
Hospital  
Barbican,  
Islington (Angel),  
Midway Park,  
Baker Street,  
St. Pancras,  
King's Cross,  
Islington (Angel),  
Newington Green,  
Leyton (Baker's Arms),  
Whips Cross

**57**  
**N57**  
Victoria  
Hyde Park Corner,  
Green Park,  
Piccadilly Circus,  
Tottenham Court Road  
Station,  
Bank  
Route 21 continues to:  
Moorgate,  
Limehouse,  
Hoxton,  
Midway Park,  
Queensway High Street,  
Hammermith,  
Stamford Brook,  
Sloane Square,  
High Road,  
Chiswick  
(Business Park)

**58**  
**N58**  
Victoria  
Hyde Park Corner,  
Green Park,  
Piccadilly Circus,  
Tottenham Court Road  
Station,  
Bank  
Route 21 continues to:  
Moorgate,  
Limehouse,  
Hoxton,  
Midway Park,  
Queensway High Street,  
Hammermith,  
Stamford Brook,  
Sloane Square,  
High Road,  
Chiswick  
(Business Park)

**59**  
**N59**  
King's Cross  
St. Pancras,  
Euston Station,  
Oxford Circus,  
Marble Arch,  
Edgware Road,  
Maida Vale,  
Kilburn,  
Cricklewood  
(Bus Garage)

**60**  
**N60**  
Aldgate  
Fenchurch Street,  
Monument,  
London Bridge,  
Elephant & Castle,  
Oxford Circus,  
Piccadilly Circus,  
Traralgar Square,  
Piccadilly Circus,  
Oxford Circus,  
Marble Arch

**61**  
**N61**  
Liverpool Street  
Bank,  
St. Paul's,  
Aldwych,  
Traralgar Square,  
Piccadilly Circus,  
Oxford Circus,  
Marble Arch

**62**  
**N62**  
Liverpool Street  
Bank,  
St. Paul's,  
Aldwych,  
Traralgar Square,  
Piccadilly Circus,  
Oxford Circus,  
Marble Arch

**63**  
**N63**  
King's Cross  
(St. Pancras)  
Farringdon Road,  
Blackfriars,  
Oxford Circus,  
Holloway (Nag's Head),  
Frien Barnet

**64**  
**N64**  
Victoria  
Ebury Bridge Road,  
Harrow Road,  
Battersea,  
Wandsworth,  
Tooting Broadway,  
Tooting Station

**65**  
**N65**  
King's Cross  
(St. Pancras)  
Farringdon Road,  
Blackfriars,  
Oxford Circus,  
Holloway (Nag's Head),  
Frien Barnet

**66**  
**N66**  
Lancaster Gate  
Paddington,  
Bayswater,  
Westbourne Grove,  
Ladbroke Grove,  
Ludgate Circus,  
Holborn Circus,  
Gray's Inn Road,  
Caledonian Road,  
Holloway (Nag's Head),  
Archway Station

**67**  
**N67**  
Victoria  
Hyde Park Corner,  
Knightsbridge,  
Kensington,  
Notting Hill Gate,  
Ebury Court,  
Kensal Rise,  
Willesden High Road,  
Willesden Green,  
Kensal Rise,  
(Bus Garage)

**68**  
**N68**  
West Norwood  
Russell Square,  
Tottenham Court Road  
Station,  
Bank  
Route 21 continues to:  
Moorgate,  
Limehouse,  
Hoxton,  
Midway Park,  
Queensway High Street,  
Hammermith,  
Stamford Brook,  
Sloane Square,  
High Road,  
Chiswick  
(Business Park)

**69**  
**N69**  
White City  
(Bus Station)  
Shepherd's Bush,  
Kensington High Street,  
South Kensington,  
Chelsea,  
Clapham Junction

**70**  
**N70**  
South Kensington  
Kensington,  
Notting Hill Gate,  
Queensway High Street,  
Hammermith,  
Stamford Brook,  
Sloane Square,  
High Road,  
Chiswick  
(Business Park)

**71**  
**N71**  
Lewisham  
New Cross,  
Old Kent Road,  
Bricklayers Arms,  
Borough,  
London Bridge,  
Monument,  
Bank  
Route 21 continues to:  
Moorgate,  
Limehouse,  
Hoxton,  
Midway Park,  
Queensway High Street,  
Hammermith,  
Stamford Brook,  
Sloane Square,  
High Road,  
Chiswick  
(Business Park)

**72**  
**N72**  
Victoria  
Hyde Park Corner,  
Green Park,  
Piccadilly Circus,  
Tottenham Court Road  
Station,  
Bank  
Route 21 continues to:  
Moorgate,  
Limehouse,  
Hoxton,  
Midway Park,  
Queensway High Street,  
Hammermith,  
Stamford Brook,  
Sloane Square,  
High Road,  
Chiswick  
(Business Park)

**73**  
**N73**  
Victoria  
Hyde Park Corner,  
Green Park,  
Piccadilly Circus,  
Tottenham Court Road  
Station,  
Bank  
Route 21 continues to:  
Moorgate,  
Limehouse,  
Hoxton,  
Midway Park,  
Queensway High Street,  
Hammermith,  
Stamford Brook,  
Sloane Square,  
High Road,  
Chiswick  
(Business Park)

**74**  
**N74**  
Baker Street Station  
Marble Arch,  
Hyde Park Corner,  
Knightsbridge,  
South Kensington,  
Clapton,  
Lea Bridge Road,  
Leyton (Baker's Arms),  
Walthamstow Central  
Station

**75**  
**N75**  
Victoria  
Hyde Park Corner,  
Green Park,  
Piccadilly Circus,  
Tottenham Court Road  
Station,  
Bank  
Route 21 continues to:  
Moorgate,  
Limehouse,  
Hoxton,  
Midway Park,  
Queensway High Street,  
Hammermith,  
Stamford Brook,  
Sloane Square,  
High Road,  
Chiswick  
(Business Park)

**76** **024hr** **Day**  
**White City (Bus Station)**  
Shepherd's Bush,  
Kensington High Street,  
South Kensington,  
Chelsea,  
Clapham Junction

**77**  
**N77**  
Victoria  
Hyde Park Corner,  
Knightsbridge,  
Kensington,  
Notting Hill Gate,  
Ebury Court,  
Kensal Rise,  
Willesden High Road,  
Willesden Green,  
Kensal Rise,  
(Bus Garage)

**78**  
**N78**  
Shoreditch  
Liverpool Street  
Station,  
Aldgate,  
Chatterton Village,  
Bermansley,  
Portman Square,  
Blackfriars,  
Peckham,  
Brixley Arms,  
Nunhead  
Route 68 continues to:  
Russell Square,  
Tottenham Court Road  
Station

**79**  
**N79**  
Traralgar Square  
Leicester Square,  
Tottenham Court Road,  
Oxford Circus,  
Marble Arch,  
Cricklewood  
(Bus Garage)

**80**  
**N80**  
Liverpool Street  
Bank,  
St. Paul's,  
Aldwych,  
Traralgar Square,  
Piccadilly Circus,  
Oxford Circus,  
Marble Arch

**81**  
**N81**  
Liverpool Street  
Bank,  
St. Paul's,  
Aldwych,  
Traralgar Square,  
Piccadilly Circus,  
Oxford Circus,  
Marble Arch

**82**  
**N82**  
Victoria  
Hyde Park Corner,  
Marble Arch,  
Portman Square,  
Baker Street,  
St. John's Wood,  
Swiss Cottage,  
Finchley Road,  
Aldwych,  
Holborn Station  
Route 68 continues to:  
Russell Square,  
Tottenham Court Road  
Station

**83**  
**N83**  
Victoria  
Hyde Park Corner,  
Marble Arch,  
Portman Square,  
Baker Street,  
St. John's Wood,  
Swiss Cottage,  
Finchley Road,  
Aldwych,  
Holborn Station  
Route 68 continues to:  
Russell Square,  
Tottenham Court Road  
Station

**84**  
**N84**  
Victoria  
Hyde Park Corner,  
Marble Arch,  
Portman Square,  
Baker Street,  
St. John's Wood,  
Swiss Cottage,  
Finchley Road,  
Aldwych,  
Holborn Station  
Route 68 continues to:  
Russell Square,  
Tottenham Court Road  
Station

**85**  
**N85**  
Victoria  
Hyde Park Corner,  
Marble Arch,  
Portman Square,  
Baker Street,  
St. John's Wood,  
Swiss Cottage,  
Finchley Road,  
Aldwych,  
Holborn Station  
Route 68 continues to:  
Russell Square,  
Tottenham Court Road  
Station

**86**  
**N86**  
Victoria  
Hyde Park Corner,  
Marble Arch,  
Portman Square,  
Baker Street,  
St. John's Wood,  
Swiss Cottage,  
Finchley Road,  
Aldwych,  
Holborn Station  
Route 68 continues to:  
Russell Square,  
Tottenham Court Road  
Station

**87**  
**N87**  
Aldwych  
Traralgar Square,  
Westminster,  
Milbank,  
Wandsworth Road,  
Clapham Junction,  
Wimbledon Park,  
New Malden,  
Kingston

**88** **024hr** **Day**  
**Camden Town**  
Garden Port Road Station,  
St. Paul's,  
Aldwych,  
Traralgar Square,  
Piccadilly Circus,  
Oxford Circus,  
Marble Arch

**89**  
**N89**  
Traralgar Square  
Aldwych,  
St. Paul's,  
Monument,  
Tower of London,  
Aldgate East,  
Stepney,  
Limehouse,  
Poplar  
Route 15 continues to:  
Blackwall  
(DLR Station)  
or Night bus N15 to:  
Canning Town

**90**  
**N90**  
Victoria  
Hyde Park Corner,  
Green Park,  
Piccadilly Circus,  
Tottenham Court Road  
Station,  
Bank  
Route 21 continues to:  
Moorgate,  
Limehouse,  
Hoxton,  
Midway Park,  
Queensway High Street,  
Hammermith,  
Stamford Brook,  
Sloane Square,  
High Road,  
Chiswick  
(Business Park)

**91**  
**N91**  
Traralgar Square  
Leicester Square,  
Tottenham Court Road,  
Oxford Circus,  
Marble Arch,  
Cricklewood  
(Bus Garage)

**92**  
**N92**  
Liverpool Street  
Bank,  
St. Paul's,  
Aldwych,  
Traralgar Square,  
Piccadilly Circus,  
Oxford Circus,  
Marble Arch

**93**  
**N93**  
Liverpool Street  
Bank,  
St. Paul's,  
Aldwych,  
Traralgar Square,  
Piccadilly Circus,  
Oxford Circus,  
Marble Arch

**94** **024hr** **Day**  
**Peckham Rye Station**  
Bank,  
St. Paul's,  
Aldwych,  
Traralgar Square,  
Piccadilly Circus,  
Oxford Circus,  
Marble Arch

**95**  
**N95**  
King's Cross  
St. Pancras,  
Euston Station,  
Oxford Circus,  
Marble Arch,  
Edgware Road,  
Maida Vale,  
Kilburn,  
Cricklewood  
(Bus Garage)

**96**  
**N96**  
Aldgate  
Fenchurch Street,  
Monument,  
London Bridge,  
Elephant & Castle,  
Oxford Circus,  
Piccadilly Circus,  
Traralgar Square,  
Piccadilly Circus,  
Oxford Circus,  
Marble Arch

**97**  
**N97**  
Liverpool Street  
Bank,  
St. Paul's,  
Aldwych,  
Traralgar Square,  
Piccadilly Circus,  
Oxford Circus,  
Marble Arch

**98**  
**N98**  
Liverpool Street  
Bank,  
St. Paul's,  
Aldwych,  
Traralgar Square,  
Piccadilly Circus,  
Oxford Circus,  
Marble Arch

**99**  
**N99**  
King's Cross  
St. Pancras,  
Euston Station,  
Oxford Circus,  
Marble Arch,  
Edgware Road,  
Maida Vale,  
Kilburn,  
Cricklewood  
(Bus Garage)

**100**  
**N100**  
Shadwell  
Liverpool Street  
Station,  
Wapping,  
Liverpool Street  
Station,  
London Wall,  
Blackfriars,  
Southwark Station,  
Elephant & Castle

**101**  
**N101**  
Liverpool Street  
Bank,  
St. Paul's,  
Aldwych,  
Traralgar Square,  
Piccadilly Circus,  
Oxford Circus,  
Marble Arch

**102**  
**N102**  
Liverpool Street  
Bank,  
St. Paul's,  
Aldwych,  
Traralgar Square,  
Piccadilly Circus,  
Oxford Circus,  
Marble Arch

**103**  
**N103**  
Liverpool Street  
Bank,  
St. Paul's,  
Aldwych,  
Traralgar Square,  
Piccadilly Circus,  
Oxford Circus,  
Marble Arch

**104**  
**N104**  
Liverpool Street  
Bank,  
St. Paul's,  
Aldwych,  
Traralgar Square,  
Piccadilly Circus,  
Oxford Circus,  
Marble Arch

**105**  
**N105**  
Liverpool Street  
Bank,  
St. Paul's,  
Aldwych,  
Traralgar Square,  
Piccadilly Circus,  
Oxford Circus,  
Marble Arch

**106**  
**N106**  
Liverpool Street  
Bank,  
St. Paul's,  
Aldwych,  
Traralgar Square,  
Piccadilly Circus,  
Oxford Circus,  
Marble Arch

**107**  
**N107**  
Liverpool Street  
Bank,  
St. Paul's,  
Aldwych,  
Traralgar Square,  
Piccadilly Circus,  
Oxford Circus,  
Marble Arch

**108**  
**N108**  
Liverpool Street  
Bank,  
St. Paul's,  
Aldwych,  
Traralgar Square,  
Piccadilly Circus,  
Oxford Circus,  
Marble Arch

**109**

# The central London bus guide



Royal Albert Hall  
Buses 9, 10, 52, 70, 360, 452

## One number for Transport for London

0343 222 1234 [tfl.gov.uk](http://tfl.gov.uk)

Use this contact for the following:

### Bus guides

For additional copies of this guide, or for bus guides for the North East, South East, South West or North West.

### Travel Information and Journey Planning (24-hours)

[tfl.gov.uk/journeyp planner](http://tfl.gov.uk/journeyp planner)

### Lost property

(for reports of items lost on TFL services) [tfl.gov.uk](http://tfl.gov.uk) and select 'More' then 'Help & Contact'.  
Lost Property Office,  
200 Baker Street,  
NW1 5RZ  
(0830-1600 Monday to Friday)

### Minicabs

Licensed minicab and private hire operators:  
text 'CAB' to 60835, [tfl.gov.uk/cabwise](http://tfl.gov.uk/cabwise)

### Oyster and Contactless payment enquiries

(0800-2000 Monday to Friday)  
[tfl.gov.uk/fares](http://tfl.gov.uk/fares)

### Comments and suggestions

(0800-2000 Monday to Friday)  
[tfl.gov.uk/contact](http://tfl.gov.uk/contact)

### TfL Customer Services

4th Floor,  
14 Pier Walk,  
SE10 0ES

### If we cannot address your concerns

contact London Travelwatch:  
020 3176 2999  
[londontravelwatch.org.uk](http://londontravelwatch.org.uk)  
169 Union Street,  
SE1 0LL

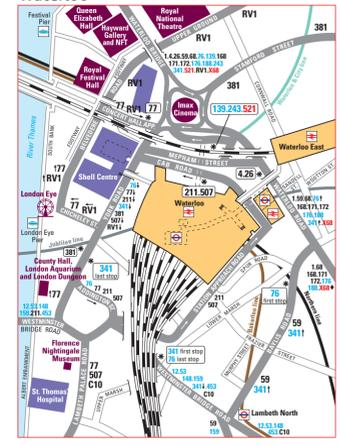
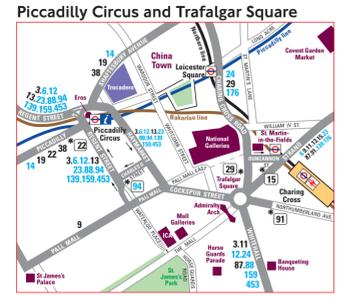
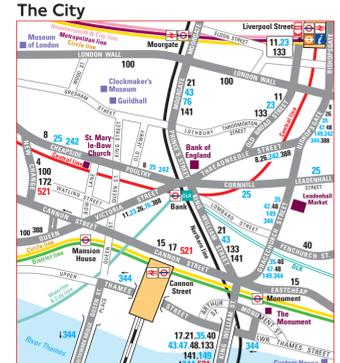
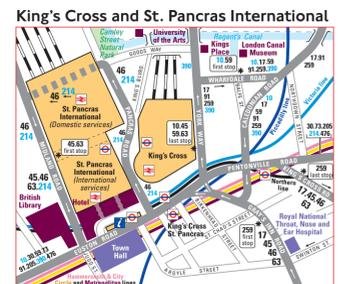
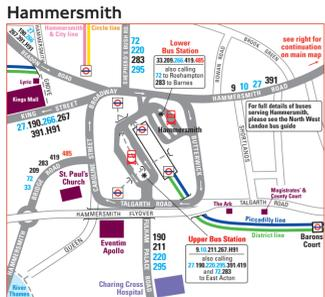
### Other contacts

#### Travel

Public transport information outside London and coaches to and from London  
[traveline.info](http://traveline.info) 0871 200 2233

#### National Rail enquiries

03457 48 49 50 (24-hours)  
[nationalrail.co.uk](http://nationalrail.co.uk)



## Night buses

Most areas of Greater London are within easy reach of at least one Night bus service. These routes operate from about midnight through to early morning every night of the week and in many cases form part of a 24-hour service with equivalent day routes.

For map of Night buses in central London please see over

## 24-hour services

A 24-hour service is provided on these routes: 6, 10, 12, 14, 23, 24, 25, 27, 35, 36, 43, 47, 52, 53 (part), 76, 88, 94, 134, 139, 148 (part), 149, 159, 176, 188, 189, 214, 242, 243, 271, 341, 344, 345, 390, 453 and C2.

In addition, the following Night buses are shown combined with the corresponding day route in the list shown overleaf:

N1, N2, N3, N7, N8, N9, N11, N13, N15, N16, N18, N19, N21, N22, N26, N28, N29, N31, N38, N44, N55, N63, N68, N73, N74, N87, N91, N98, N113, N133, N136, N137, N155, N171, N253, N343 and N381.

The following Night bus routes also run in central London.

<b>N5</b> Trafalgar Square Totterham Court Road Euston Station	<b>N97</b> Piccadilly Circus Green Park Camden Town Hampstead Golden Green Hendon Colindale Burnt Oak Edgware	<b>N207</b> Holborn Totterham Court Road Station Oxford Circus Marble Arch Bayswater Road Notting Hill Gate Shepherd's Bush Acton Vale Acton Ealing West Ealing Hanwell Southall Hayes End Hillingdon Hill Uxbridge
<b>N20</b> Trafalgar Square Leicester Square Westminster Court Road Euston Station Camden Town Archway Highgate Station Finchley Whitehorse Barnet Church	<b>N109</b> Oxford Circus Piccadilly Circus Trafalgar Square Westminster Court Road Kennington Oval Brixton Brixton Hill Stream Hill Totterham Court Road Camden Town Holloway (Nag's Head) Finsbury Park Major House Seven Sisters Totterham Upper Edmonton Edmonton Green Ponders End Enfield Highway Waltham Cross	<b>N279</b> Trafalgar Square Leicester Square Totterham Court Road Camden Town Holloway (Nag's Head) Finsbury Park Major House Seven Sisters Totterham Upper Edmonton Edmonton Green Ponders End Enfield Highway Waltham Cross
<b>N41</b> Trafalgar Square Leicester Square Totterham Court Road Station Bromleybury Mount Pleasant Islington (Angel) Highbury & Islington Stagg's Estate Holloway (Nag's Head) Archway Hornsey Rise Crouch End Turnpike Lane West Green Road Seven Sisters Totterham St. Mary Cray Station	<b>N199</b> Trafalgar Square Leicester Square St. Paul's Monument London Bridge Mount Pleasant Islington (Angel) Canada Water Surrey Quays Stagg's Estate Deptford Greenwich Froggy Estate Bromley Bromley Common Southborough Putts Wood Croydon St. Mary Cray Station	<b>N550</b> Trafalgar Square Victoria Edgware Blackfriars Bank Aligate Limehouse Isle of Dogs Poplar Canning Town
<b>N89</b> Trafalgar Square Blackfriars Elephant & Castle Camden Green Peckham New Cross Deptford Lewisham Blackheath Village Shooter's Hill Welling Colliers Lane Erith	<b>N205</b> Paddington Station Edgware Road Station Marylebone Station Baker Street Station Euston Station St. Pancras King's Cross Islington (Angel) Old Street Station Shoreditch Liverpool Street Station Welling Whitechapel Mile End Bow Church Stratford City East Village (Stratford) Leyton (Drapers Field)	<b>N551</b> Trafalgar Square St. Paul's Bank Aligate The Highway Limehouse Poplar Canning Town Kier Hardie Estate Custom House Beckton Gallions Reach Shopping Park



Bus guide March 2016  
**London**  
Central London Buses

## Buses are cash free

You can pay for fares using your Oyster card or contactless payment card.

You can top-up Oyster at any participating shop, station or online.

We welcome your feedback on this guide. Please email [printedinfo@tfl.gov.uk](mailto:printedinfo@tfl.gov.uk).

- [tfl.gov.uk](http://tfl.gov.uk)
- 24 hour travel information 0343 222 1234\*
- Sign up for email updates [tfl.gov.uk/emailupdates](http://tfl.gov.uk/emailupdates)
- @TfLBusAlerts

\*Service and network charges may apply. See [tfl.gov.uk/terms](http://tfl.gov.uk/terms) for details.